



THIS MAP WAS COMPILED BY:

CITY MAPS

Development Information and GIS

Tel: +27 21 487 2711 Fax: +27 21 487 2821 city.maps@capetown.gov.za



· Business names, economic activity and contact details

- Business contact details were verified directly from
- In the event that the name or economic activity of a business could not be identified during primary data collection and it does not have an active website or contact details available to confirm business details it has been listed as unattainable.



PAROW INDUSTRIA





For more information on this industrial area contact:

Economic.Research@capetown.gov.za





Parow Industria | 2017

Making progress possible. Together.

PAROW INDUSTRIA

For more information contact: Economic.Research@capetown.gov.za



PAROW INDUSTRIA AT A GLANCE

TREND IN ECONOMIC ACTIVITY BETWEEN 2014 AND 2016

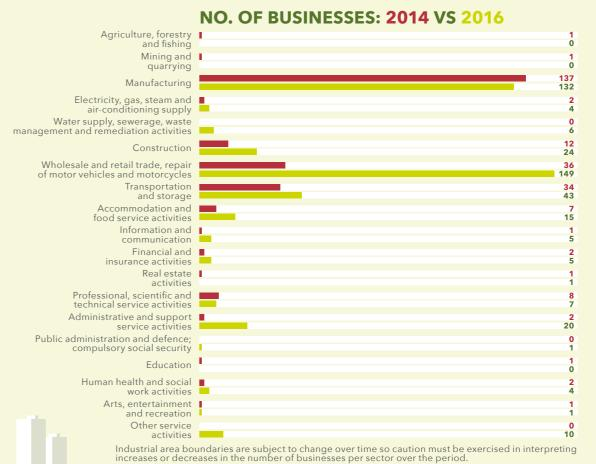
Parow Industria is plotted across 177 land parcels, 95% (169 land parcels) of which are occupied by economic activity while the remaining 5% (8 land parcels) is not economically active.

The economically active land parcels constitute 434 businesses. Of the 434 businesses, 427 businesses could be identified and the remaining 7 businesses could not be identified.

177 LAND PARCELS

434 BUSINESSES





Agriculture, forestry and fishing

DECREASED BY 1

Manufacturing

DECREASED BY 5

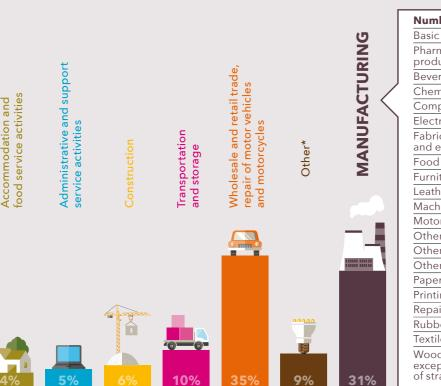
INCREASED BY 113

Wholesale and retail trade, repair of motor vehicles and motorcycles

> INCREASED BY 18

Administrative and support service activities

ECONOMIC ACTIVITY OF BUSINESSES





*Information and communication; Real estate activities; Financial and insurance activities; Public administration and defence, compulsory social security service activities; Human health and social work activities; Arts, entertainment and recreation; Other service activities; Electricity, gas, steam and air-conditioning supply; Water supply, sewerage, waste management and remediation activities; Professional, scientific and technical activities

PROPERTIES AVAILABLE

● 0 - 4 999 m² ● 5 000 - 9 999 m² ● 10 000 - 49 999 m² ● 50 000 - 99 000 m² ● 100 000+ m²

VACANT LAND PARCELS

TI AND PARCEIS





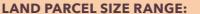
RANGE OF SQM LAND:

53 000 m² - 65 000 m²



RANGE OF SQM LAND*:

 $0 \text{ m}^2 - 0 \text{ m}^2$







0 0 0 0